Flood and Coastal Risk Management in the Welland & Nene Catchment



Ben Thornely – Area Flood Risk Manager, Environment Agency Josie Bateman – Flood and Water Manager, Northants County Council

November 2015



Overview

- ♦ FWM Act 2010 → Roles and Responsibilities
- Nature of Flood Risk in Northamptonshire & Northampton
- Capital/Maintenance funding & Partnership Working
- Growth EA and NCC input to the planning system
- Key partners and ways of working
- Incident Management
- Section 19 Flood Investigations
- Key sites



Flood and Water Management Act (2010)

- The Act clarifies legal responsibilities for different forms of flooding
- Creates the Concept of a Lead Local Flood Authority (County/Unitary)
- Partnership working is a key theme



Roles and Responsibilities

Environment Agency	Lead Local Flood Authority	Water Company
Flooding from "main river" watercourses (e.g. The Nene) and overview of all flood risks	Flooding from surface runoff, groundwater, and ordinary watercourses	Flooding from Water pipe leaks, overloaded sewers.



Nature of Flood Risk Northamptonshire

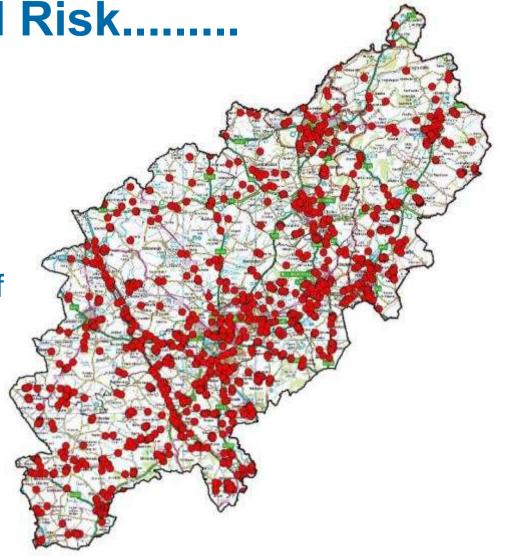
- Extremely varied and widespread risk
- Significantly affected in the Easter 1998 floods
- Sources of recent flooding:
 - Main River
 - Ordinary Watercourses
 - Surface Water
 - Agricultural Runoff
 - Groundwater



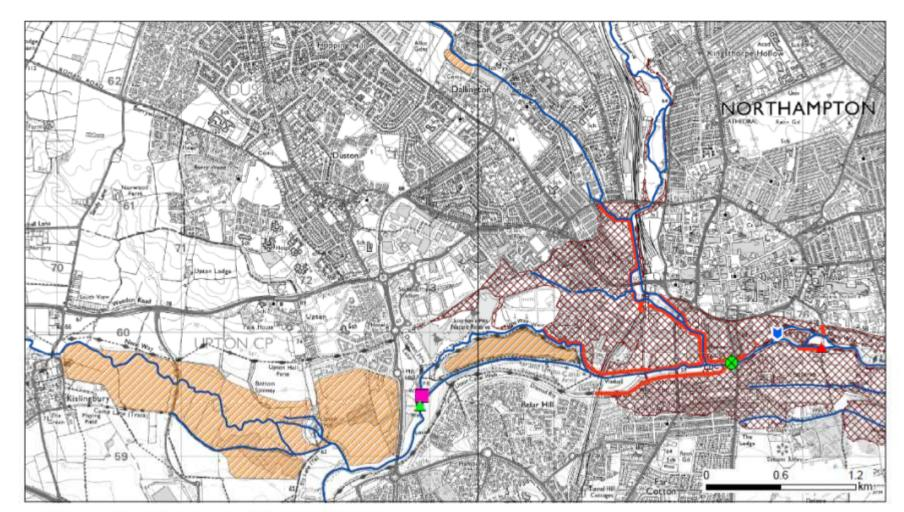


The Widespread Risk.....

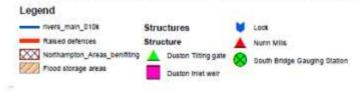
- Collated from a wide variety of sources
- Data capture from Jan 2011 to current day
- Includes a great deal of information within the system







Northampton defences and flood storgae

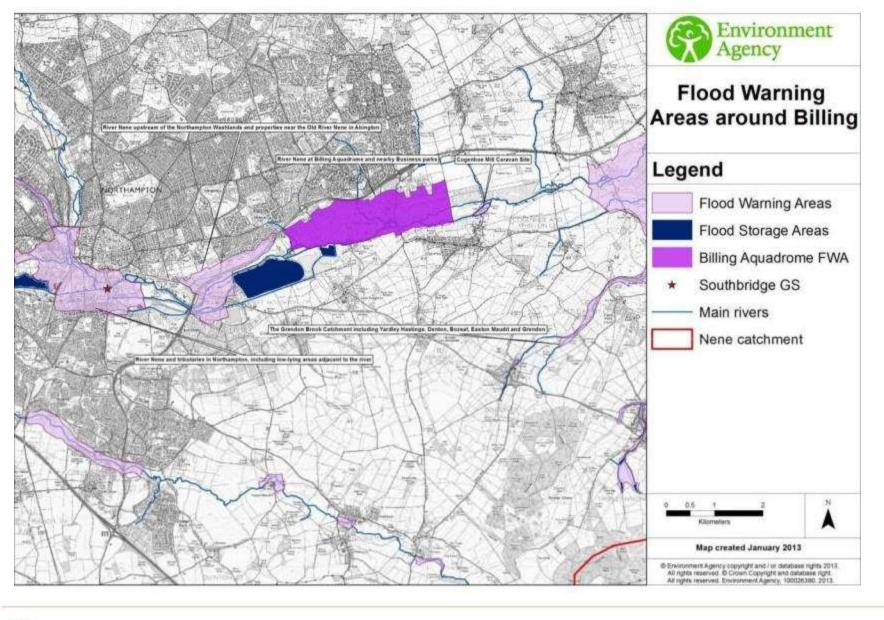


Environment Agency



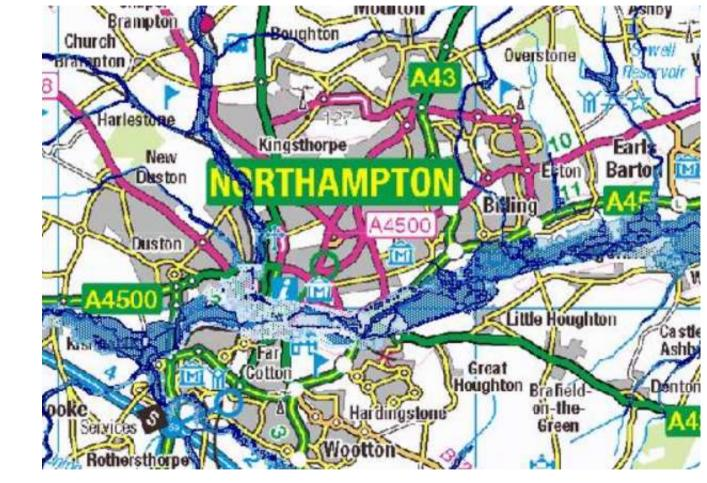
20

© Crown copyright and database rights 2013 Ordinance Survey 100024198 © Environment Agency copyright and/or database rights 2013. All rights reserved.





Northampton flood zones





Capital/Maintenance funding & Partnership working

- Medium Term Plan 6 year capital investment
- Working with Lead Local Flood Authorities, Local Authorities, Internal Drainage Boards, other partners & 'Communities at Risk'
- Operations
 - Field teams based in Kettering & Spalding Depots
 - Incident Management 24/7 management of rivers
- Description
 Description
 A state of the stat



Northampton - Dredging





Growth

Northamptonshire is the largest single growth area outside London and has one of the fastest growing populations in England with a current population of about 700,000.' NCC's '10 point Plan' March 2013

Typically large urban extensions e.g. Upton, St Crispins, Harleston Firs & Dallington Heath

Surface Water transition to LLFAs & EA support

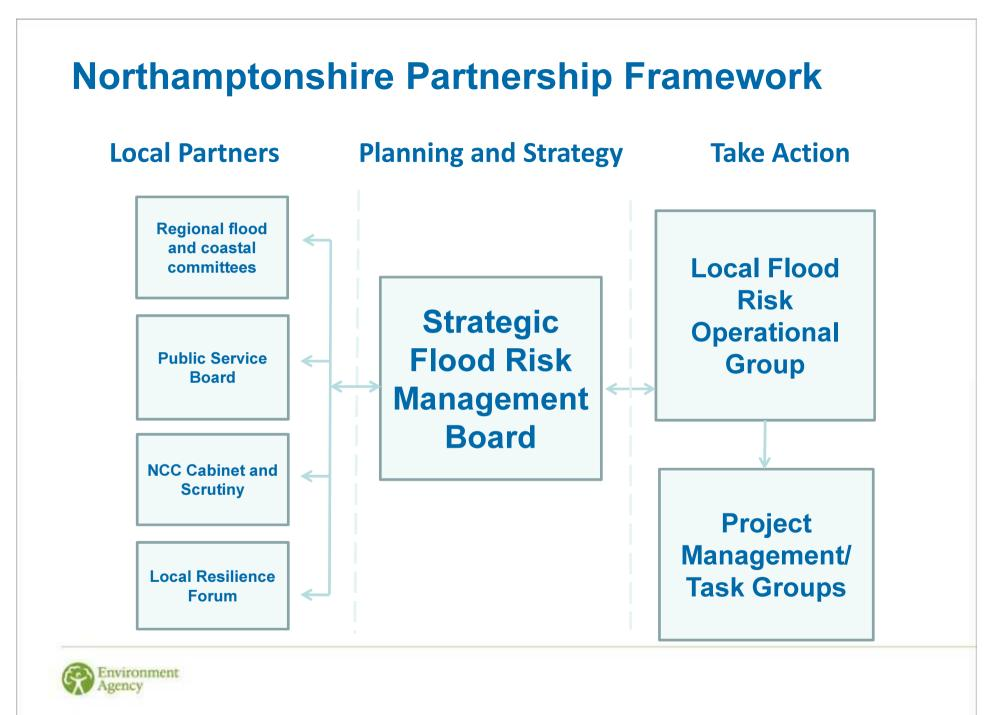


Key partners ♦ LLFAs = NCC, PCC, Rutland CC Other RMAs Local Authorities - NBC Internal Drainage Boards = NLD, W&D, South Holland Anglian Water Services Local Resilience Forum (LRF) Multi-Agency Flood Plan

Multi-Agency response to future flooding is critical

MPs – good working relationship





Incident Management

Operational work

Incident Management

24/7 monitoring and incident response capability

Field teams capable of responding

Exercise Nimbus – 5 November 2015 – cross boundary exercise with Cams and Beds

EA interaction with Lead Local Flood Authorities & other partners



Section 19 Flood Investigations

Local Thresholds:

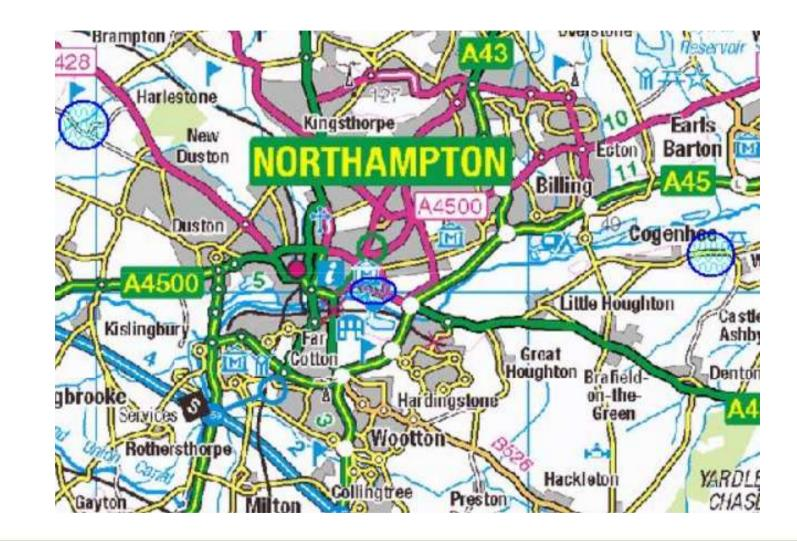
- Flooding has affected critical infrastructure for a period in excess of 3 hours from the onset of flooding
- Internal flooding of one property has been experienced on more than one occasion in the last 5 years
- Internal flooding of five properties in close proximity has been experienced during one single flood incident

Desk-based investigations for those that do not meet the threshold

No future amendments to the thresholds proposed



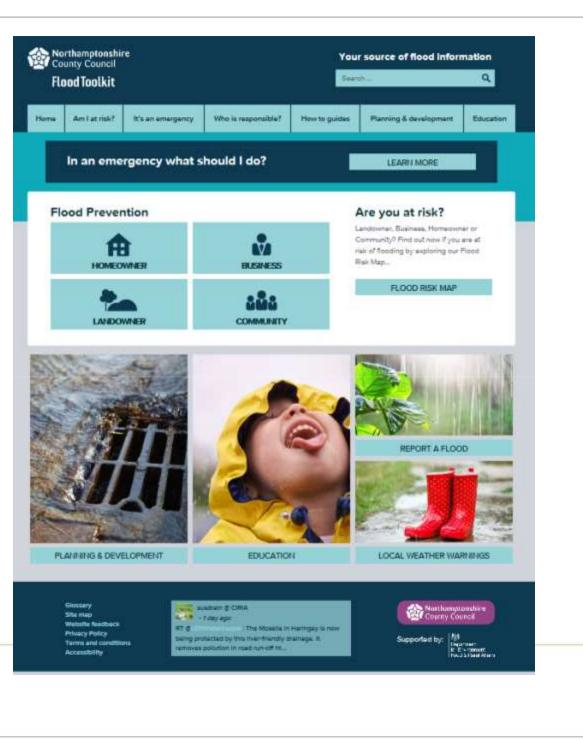
Flood Investigations Map – Flood Toolkit





Northants Flood Toolkit

www.floodtoolkit.com





Northampton Washlands

Large FSR built in 1980s to manage SW runoff from Brackmills Industrial Estate

Enables downstream river levels to be controlled - up to a point...

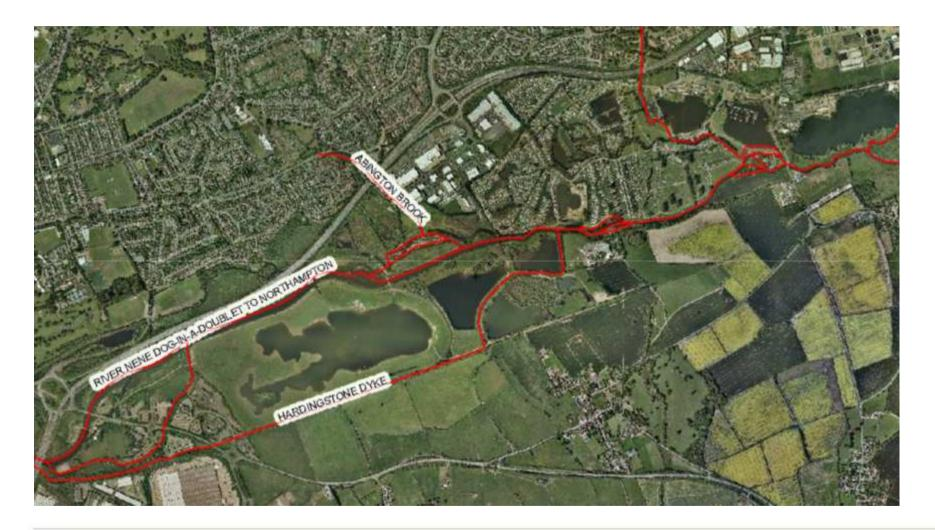
Often misunderstood...



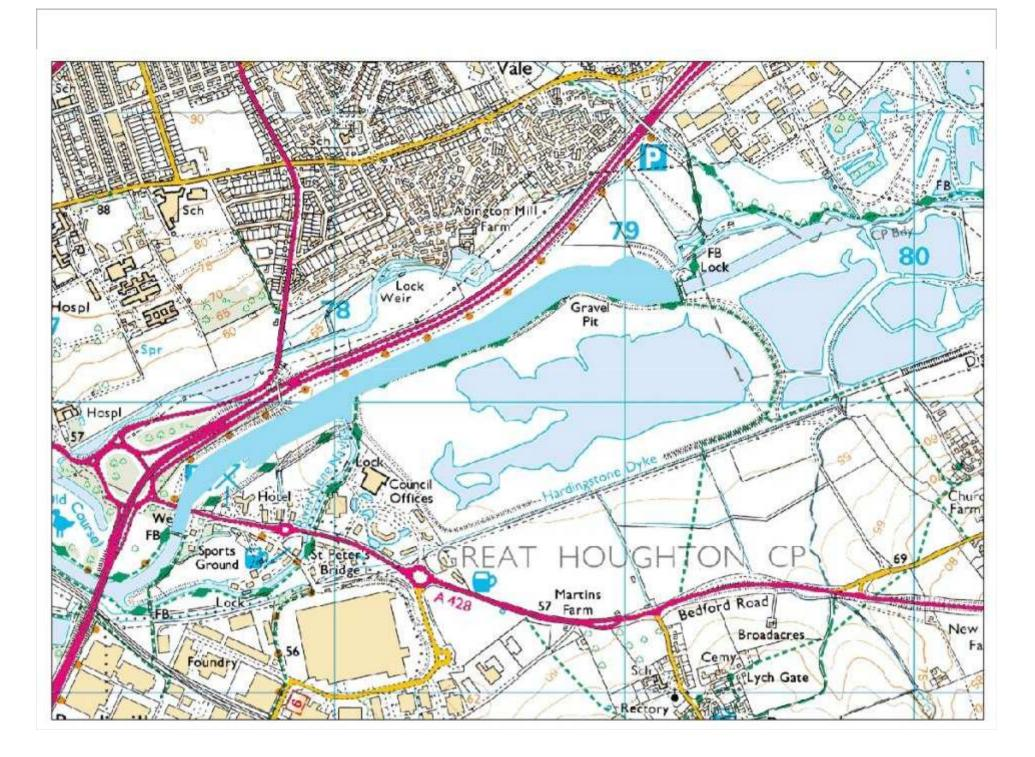


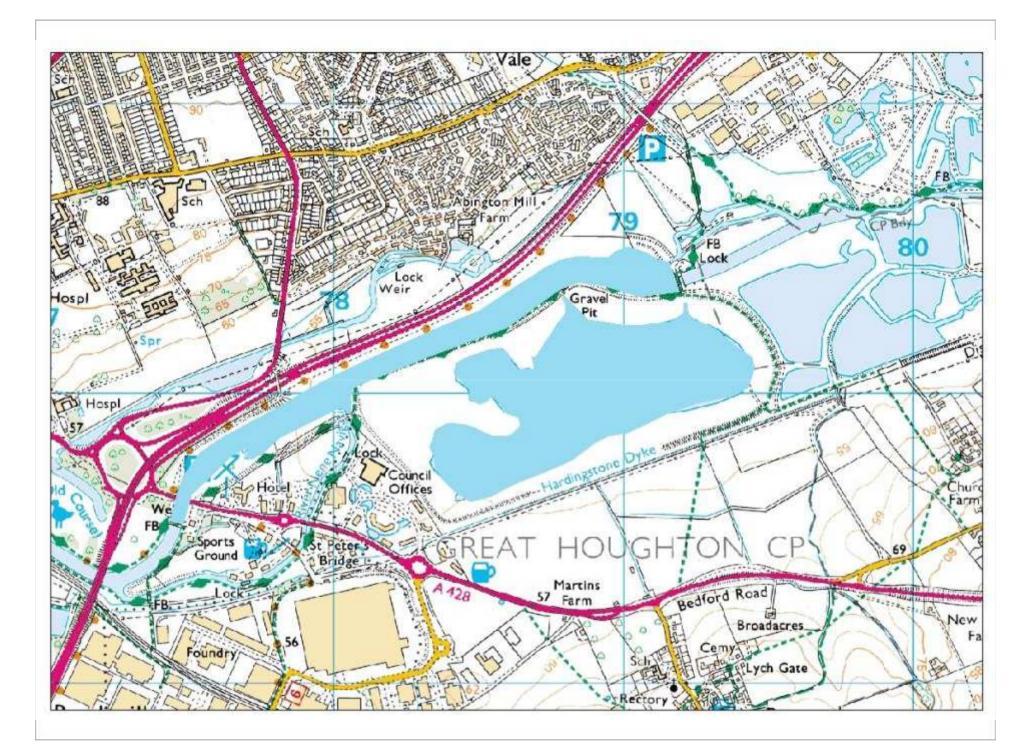


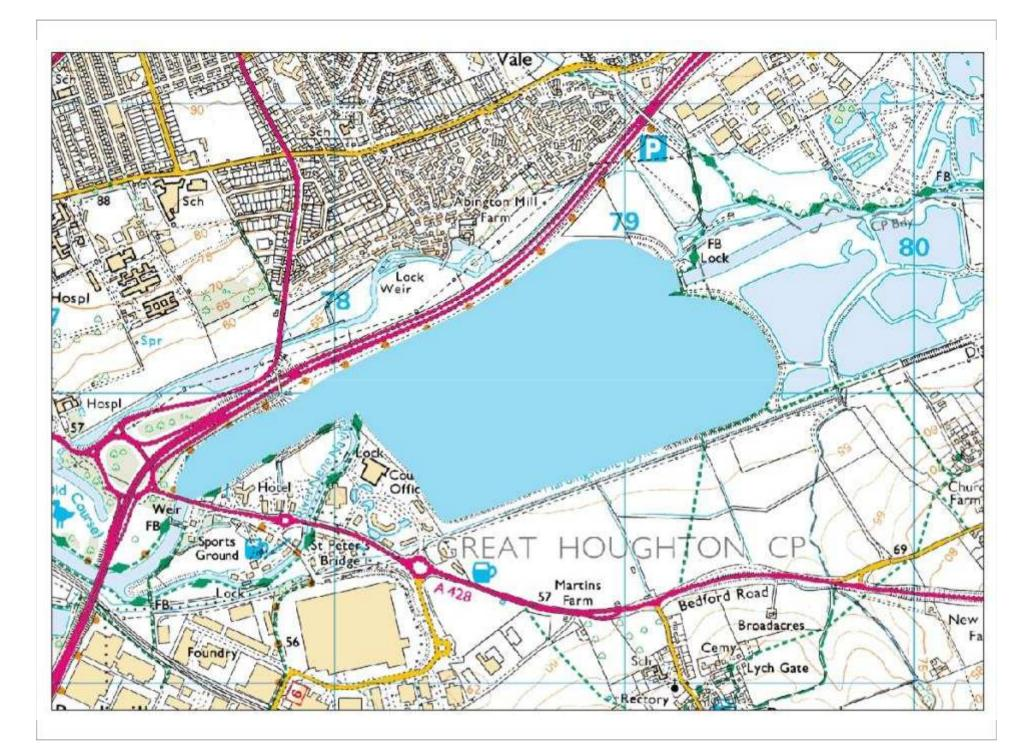
Northampton Washlands and Billing Aquadrome

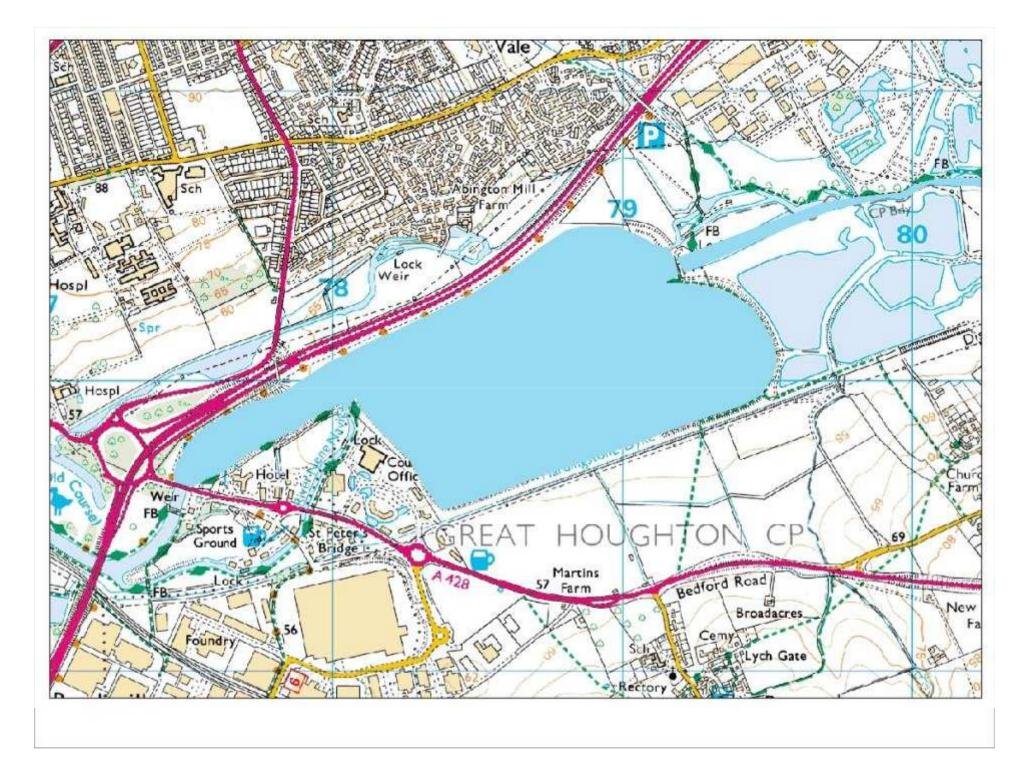












Operation – View downstream





2012 Flood History

- **Flood Warnings Issued:**
 - Silling Aquadrome: 3 events, 21 days
 - 30th April 3rd May
 - 22nd Nov 29th Nov
 - 21st Dec 29th Dec
 - Solution Cogenhoe Mill Caravan Park: 7 events, 41 days
 - 30th April 3rd May
 - 14th July 17th July
 - 1st Nov 2nd Nov
 - 4th Nov 7th Nov
 - 21st Nov 29th Nov
 - 14th Dec 16th Dec
 - 20th Dec 1st Jan



Aerial View Billing Aquadrome: 23 November 2012





Billing Aquadrome: 22 November 2012





Any questions?



